Using Interactive Digital Storytelling to Engage the Public in Watershed Planning

(The Lake Charlevoix Story)



Donald D. Carpenter, PhD, PE, LEED AP
Rachel Pieschek, PE



Presentation Overview

- Charrettes & Public Visioning
- Virtual Methods of Public Engagement
- Lake Charlevoix GSI Project
 - Project Overview
 - ESRI StoryMap Example
 - Survey123 Results
- Lessons Learned



Charrette



Assets, Weaknesses, Barriers, & Connections

Future "Visions"

Preferred Alternative



Concepts and Visioning





Visioning Board



Dot Voting

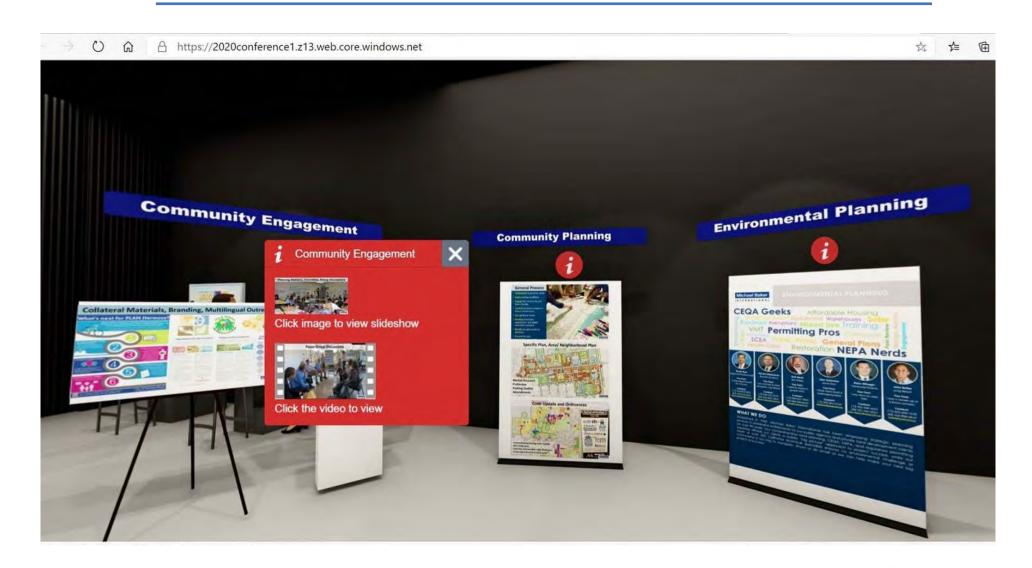




Actual CoVID "Charrette" Photo



Virtual Room





Online Engagement - Platforms

- Facebook/Social Media
- Mural
- ESRI Storymaps
- Miro
- CivicInsight
- CrowdGauge
- SessionLab

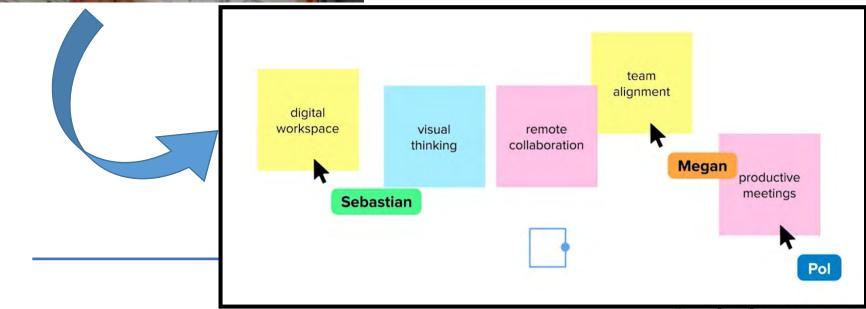




Mural

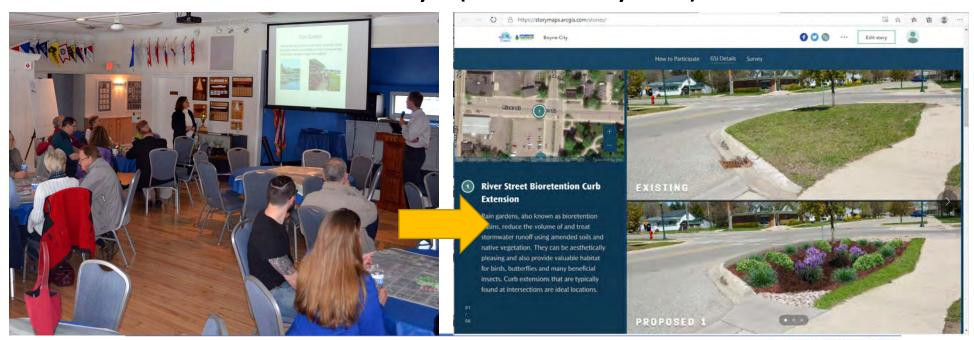


- "Sticky" notes
- Comments & Sketches
- Photo & Video
- Support



Esri StoryMaps

- Users Directed Through Project
- Photo & Video
- Interactive Maps
- Embedded Surveys (Esri Survey123)





Lake Charlevoix Watershed GSI Implementation Project



Goal – Preserve and protect the high quality of the Lake Charlevoix Watershed with Green Stormwater Infrastructure.

Tasks – Community Engagement, Planning, Visioning, Modeling & Conceptual Cost Estimating









Lake Charlevoix Watershed

Charlevoix 2,499 people

East Jordan 2,350 people



Boyne City
3,750 people

DA = 332 sq. miles SA = 917,200 acres

3rd Largest Lake in Michigan



Green Stormwater Infrastructure

- Bioretention Cells/Rain Gardens
- Vegetated Swales and Bioswales
- Planter Boxes
- Street Trees and Tree Box Filters
- Infiltration Galleries or Swales
- Permeable Pavement

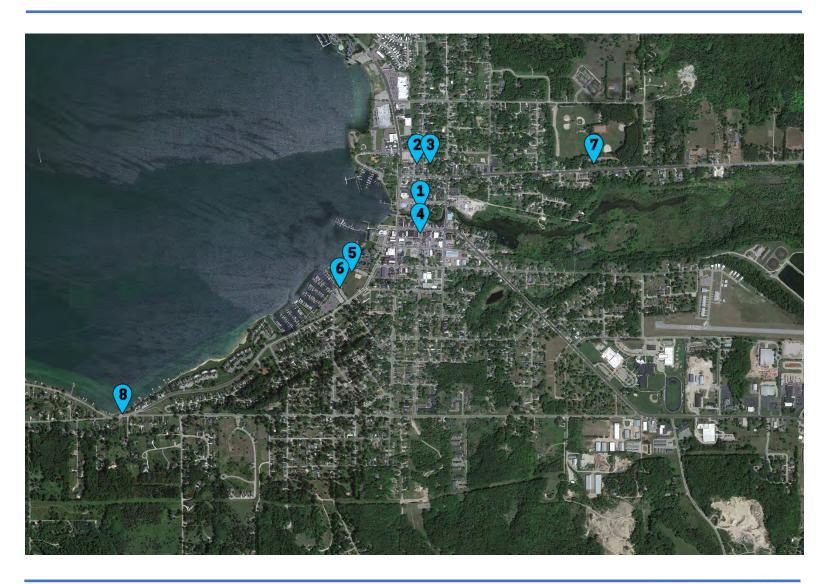




Boyne City

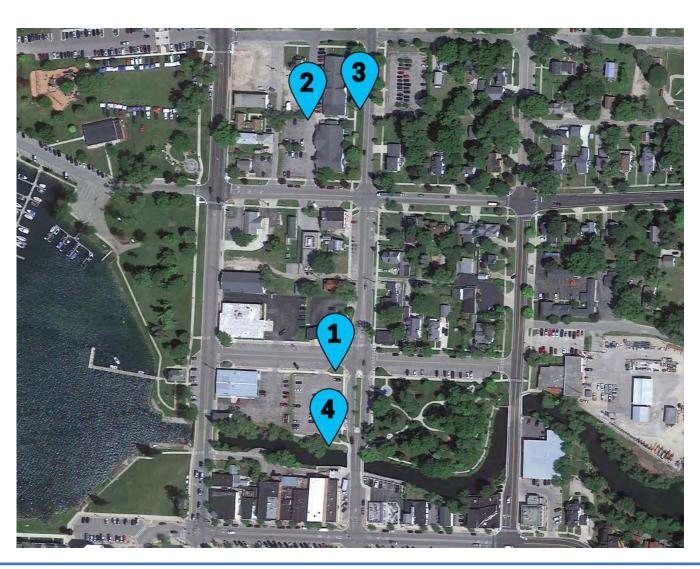


Boyne City





Downtown (Sites 1 - 4)





1 - Bioretention Curb Extension - Existing





1 - Bioretention Curb Extension - Proposed





2 - Green Alley - Existing





2 - Green Alley - Proposed





3 - Roadside Swale - Existing






3 - Roadside Swale - Proposed A





3 - Roadside Swale - Proposed B





3 - Roadside Swale - Proposed C

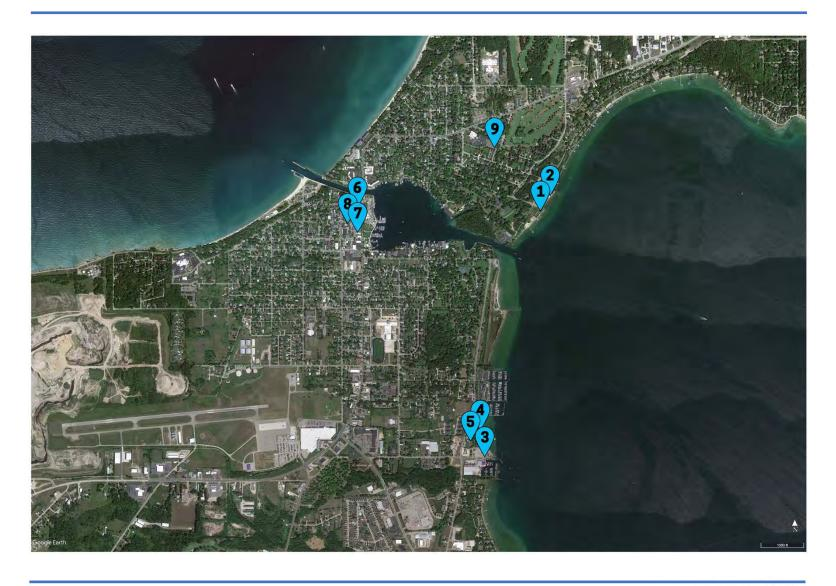




Charlevoix



Charlevoix





Ferry Beach & Boat Launch (Sites 3-5)





3 - Ferry Beach Boat Launch Shoreline - Existing





3 - Ferry Beach Boat Launch Shoreline - Proposed A





3 - Ferry Beach Boat Launch Shoreline - Proposed B






3 - Ferry Beach Boat Launch Shoreline - Proposed C






5 - Ferry Beach Wetland - Existing



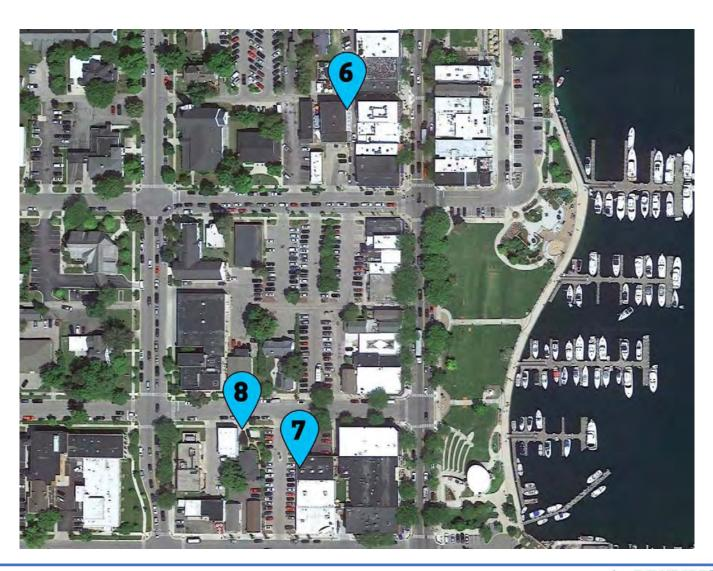


5 - Ferry Beach Wetland - Proposed





Downtown (Sites 6-8)






6 - Downtown Stormwater Planter Boxes - Existing





6 - Downtown Stormwater Planter Boxes - Proposed





7 - Downtown Bioretention - Existing





7 - Downtown Bioretention - Proposed

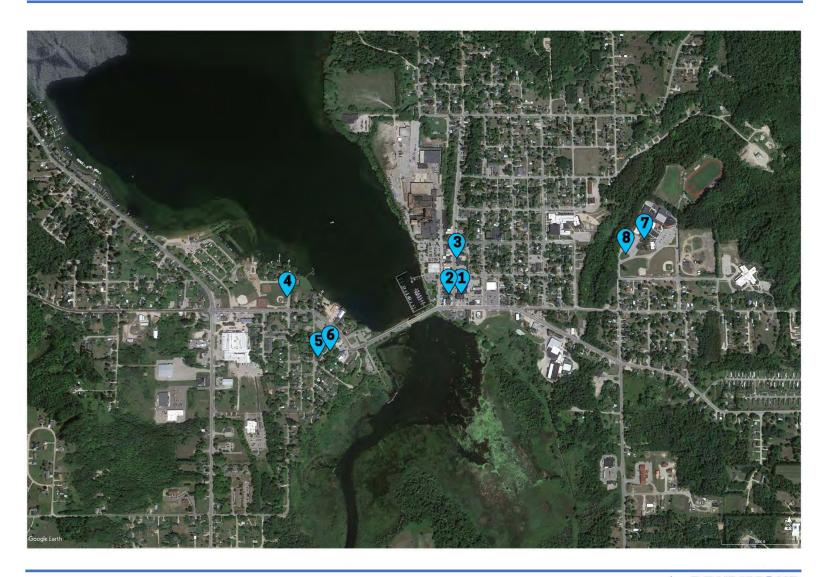




East Jordan



East Jordan





Downtown (Sites 1-3)





1 - Downtown Bioretention Crosswalk - Existing






1 - Downtown Crosswalk Bioretention - Proposed





2 - Downtown Stormwater Tree Boxes - Existing





2 - Downtown Stormwater Tree Boxes - Proposed





2 - Downtown Stormwater Tree Boxes - Proposed





3 - Downtown Bioretention - Existing





3 - Downtown Bioretention - Proposed





East Jordan Schools (Sites 7 & 8)





7 - East Jordan Schools Rain Garden - Existing





7 - East Jordan Schools Rain Garden - Proposed





8 - East Jordan Schools - Existing





8 - East Jordan Schools - Proposed A





8 - East Jordan Schools - Proposed B





8 - East Jordan Schools - Proposed C



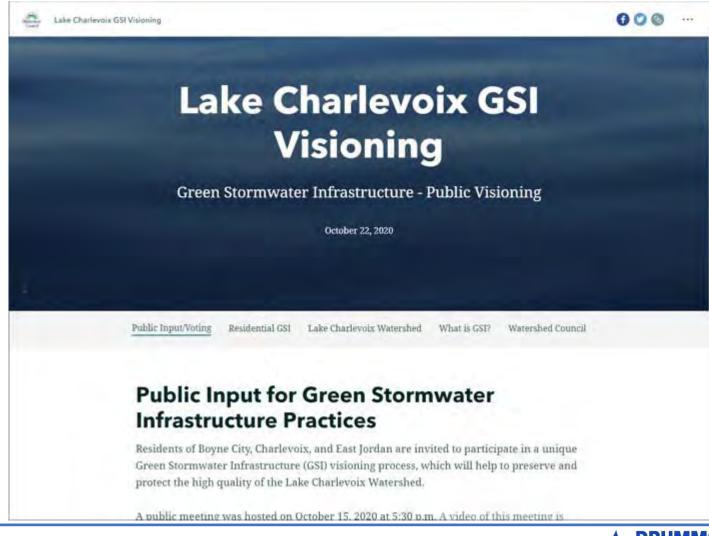


Example ESRI StoryMap East Jordan



ESRI StoryMap - Live Demo

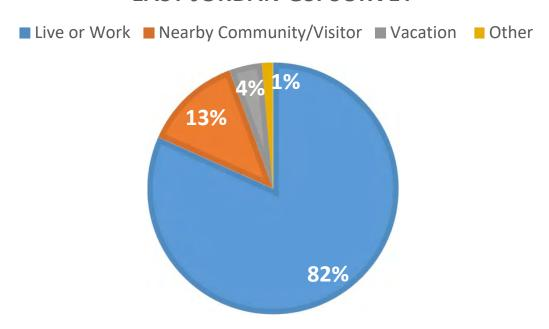
Link: https://arcg.is/0iWbz5





Participants

EAST JORDAN GSI SURVEY



- Limited submissions to one per browser
 - Internet cookies
 - Geolocation/IP address



Embedded Survey

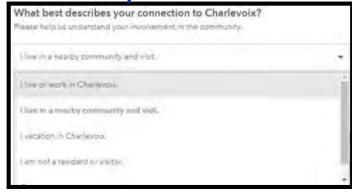


	Proposed 8A	Proposed 8B	Proposed 8C	None
8 - East Jordan Shools Maple Street Entrance	0	0	0	0

engineering + research

Types of Questions

Drop Down List

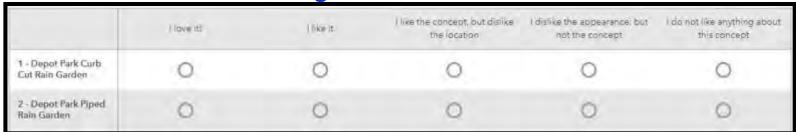





Drag and Drop Ranking

	the GSI concepts. Indicate the concepts in order of what you want to see implemented.
0	1 - Depot Park Curb Cut Rain Garden
(3)	2 - Depot Fark Piped Rain Garden
(3)	3-Ferry Beach Boat Ramp Shoreline
(1)	4 - Ferry Beach Parking Lot Bioretention

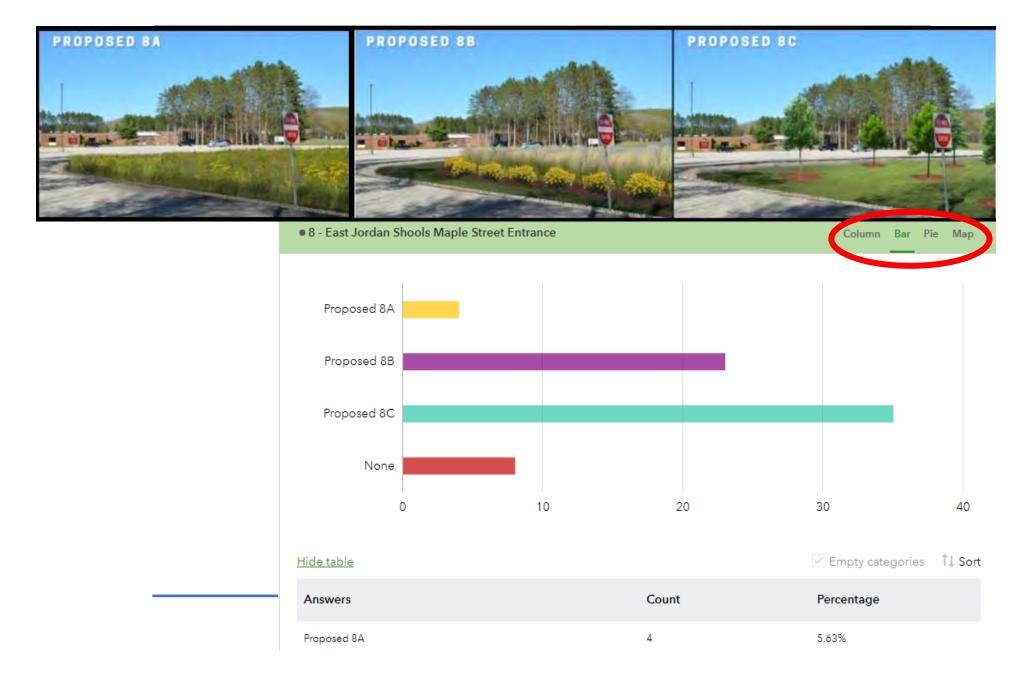
Single Choice Grid



Likert



Results



Drag and Drop Ranking

- Weighted Average Results
- Results Need Filtering
- Difficult for Phone Users



Lessons Learned



How are users accessing the data?

Virtual Media Access



Tablet



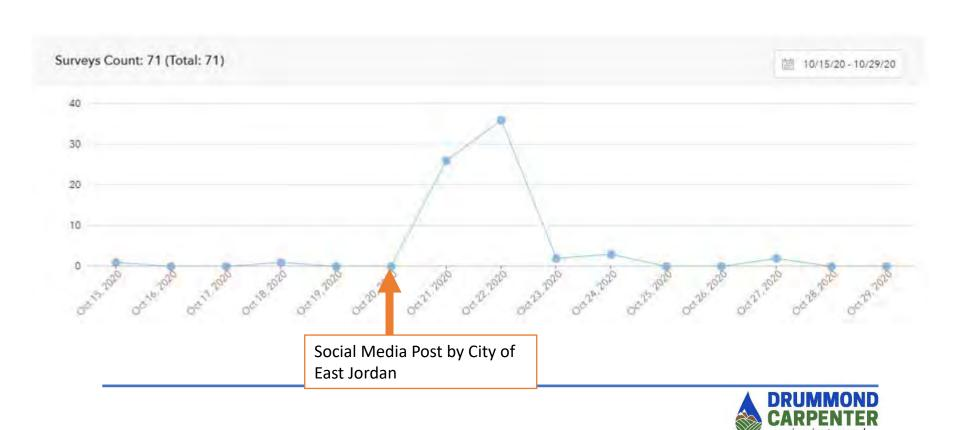
Phone





Power of Social Media and Social Diffusion

- Population 2,350
 - 71 survey participants (As of Oct 29)
 - 3% Participation in online survey
 - Survey still active Oct 15 Dec 1
- FB Page followers: 3,110 people



Online vs In-Person Civility

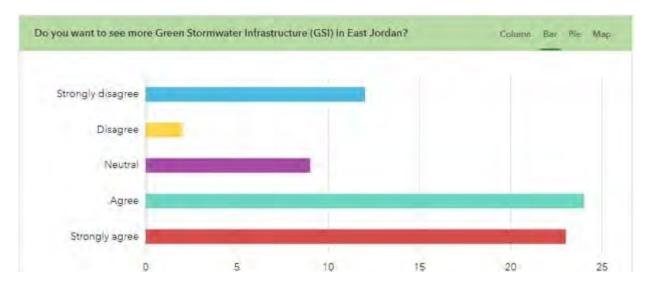
- Trained Facilitators/Moderators
- Vocal Minority & Silent Majority
- Respect





Comments in Context

"It's a beautiful idea, but right now our town needs other things. The gardens are nice, but unrealistic. This is not the year to "beautify" EJ, and the lake is fine. Too many are struggling. This plan is insulting to all those struggling."



"We are not as concerned with these little upgrades as we are with our road quality, sidewalk quality, removal of EJ foundry, and other much needed projects."



Questions?

